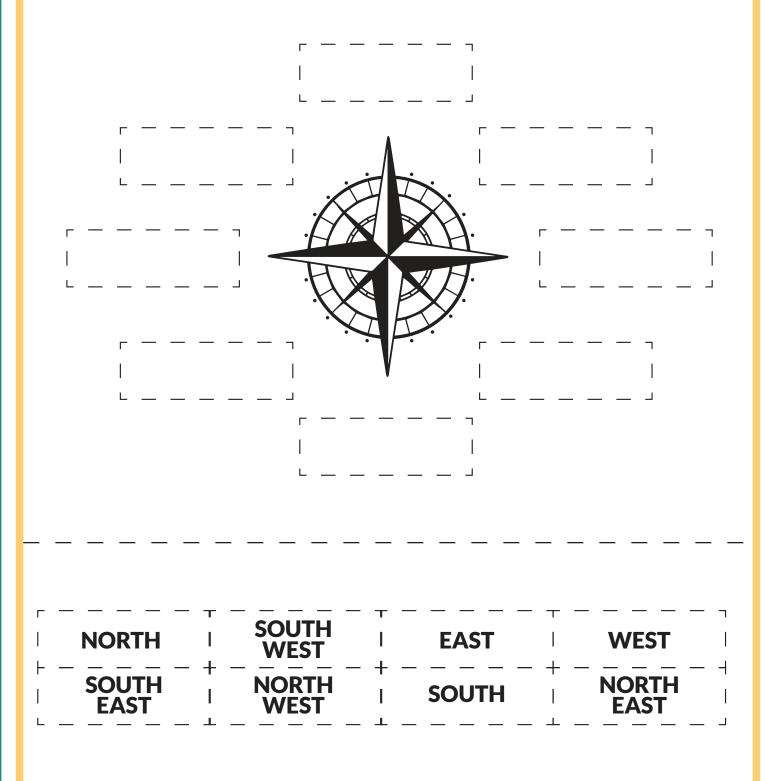
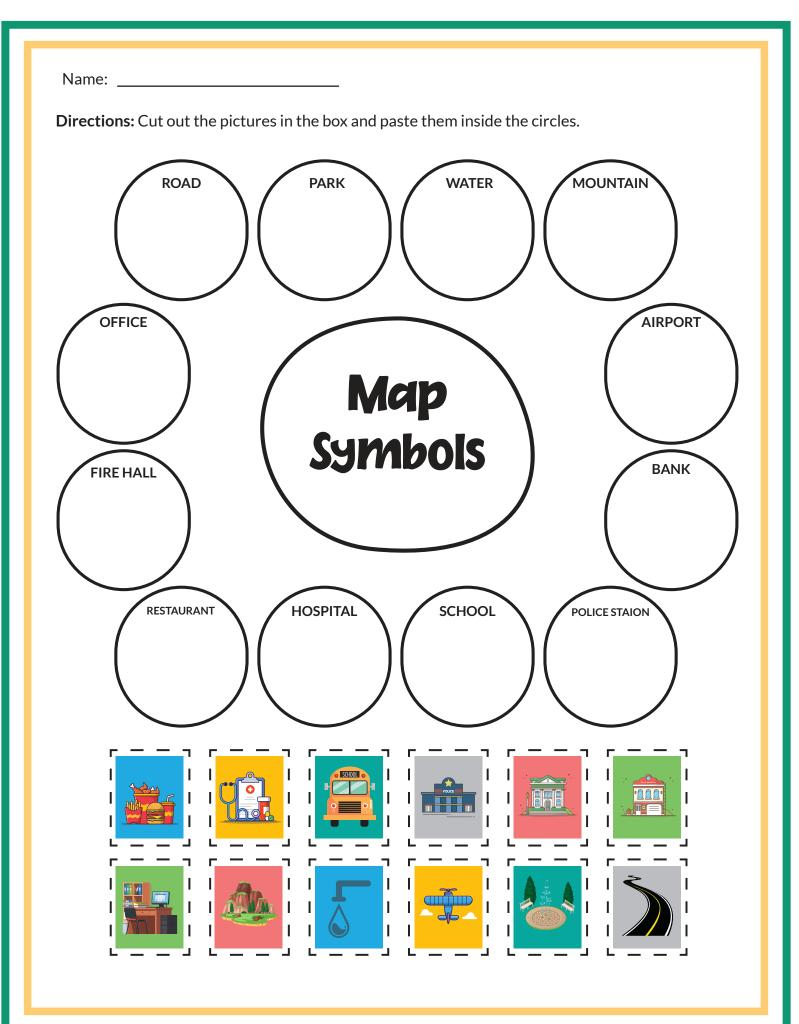
Name: _

Compass Points

Directions: Cut out the direction names and paste them onto the compass box.






Name: _____

Reading a Map

Directions: Study the map of the park. Then complete the steps below.

- 1. How many picnic tables are in the park? _____
- 2. Draw a circle around the swings.
- 3. Color the trash cans blue.
- 4. Draw a triangle around the stop sign.
- 5. How many slides are in the park? _____



MAP KEY









SLIDE

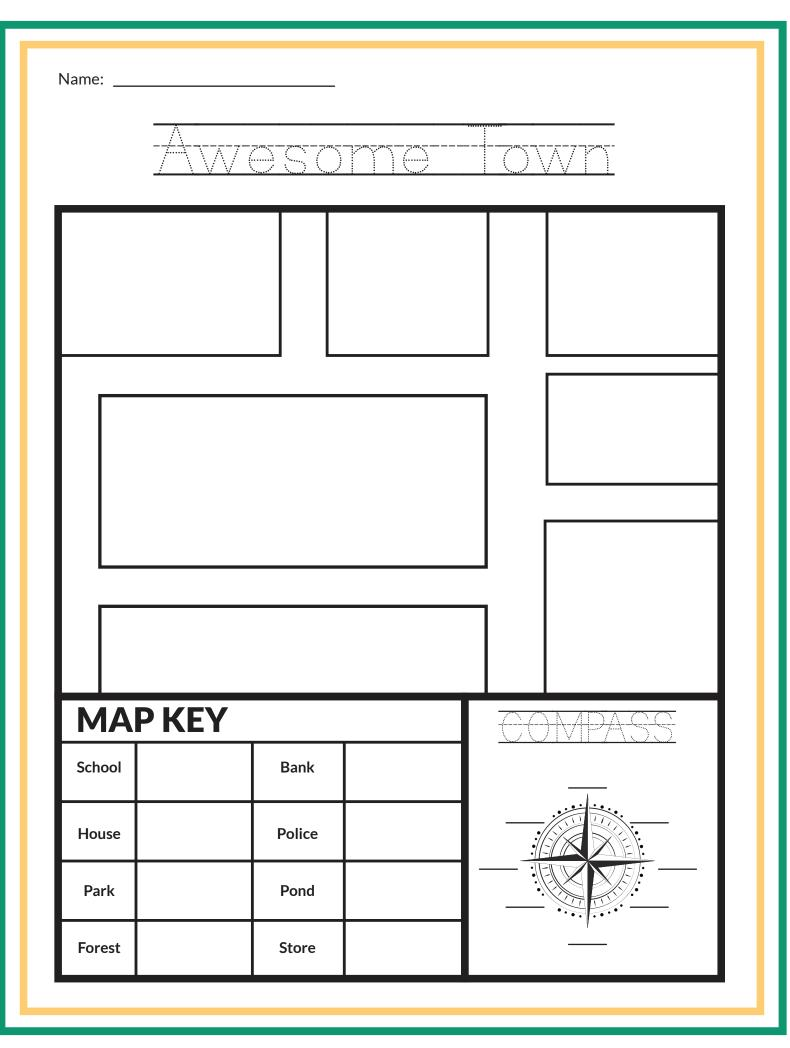


TRASH

PICNIC TABLE

STOP SIGN

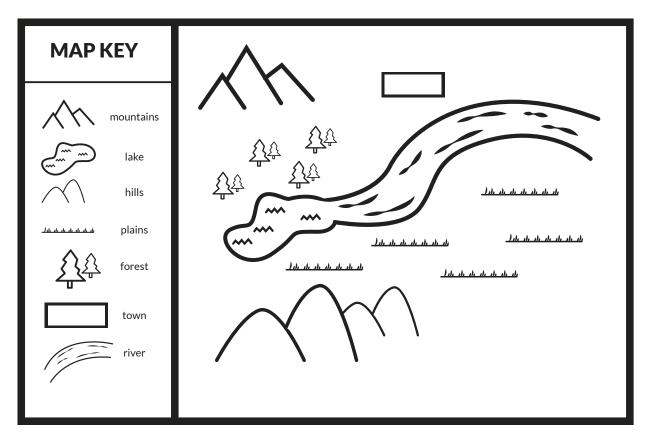
SWINGS



Name: _

North, South, East, or West

Directions: Use the map to complete the sentences below. Circle the correct answer, then write it in the space provided.



1. The town is of the forest.	NORTH	SOUTH	EAST	WEST
2. The lake is of the river.	NORTH	SOUTH	EAST	WEST
3. The river is of the mountains.	NORTH	SOUTH	EAST	WEST
4. The town is of the plain.	NORTH	SOUTH	EAST	WEST
5. The forest is <u></u> of the river.	NORTH	SOUTH	EAST	WEST
6. The hills areof the plain.	NORTH	SOUTH	EAST	WEST

Name:



